
ACTIVE LIVING CENTRE

MARATHON, ON

Nov 03, 2022



Hapa Collaborativ Landscape Architecture Urban Design 403-375 West Fifth Aver Vancouver, BC V5Y 1J6 604 909 4150 hapacobo.com HAPA COLLABORATIVE



Articulate the Industrial Footprint

Experience

Indigenous Heritage



The overall goal is to:

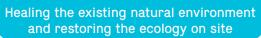
Use the Active Living Center as a driver for waterfront development; stimulating local economy & putting Marathon on the map.

Empower health and wellness for individuals and groups with a wide range of recreational and contemplative programming











Activate the Waterfront



Amplify

Natural Features

Reconnect with Surrounding Landscape

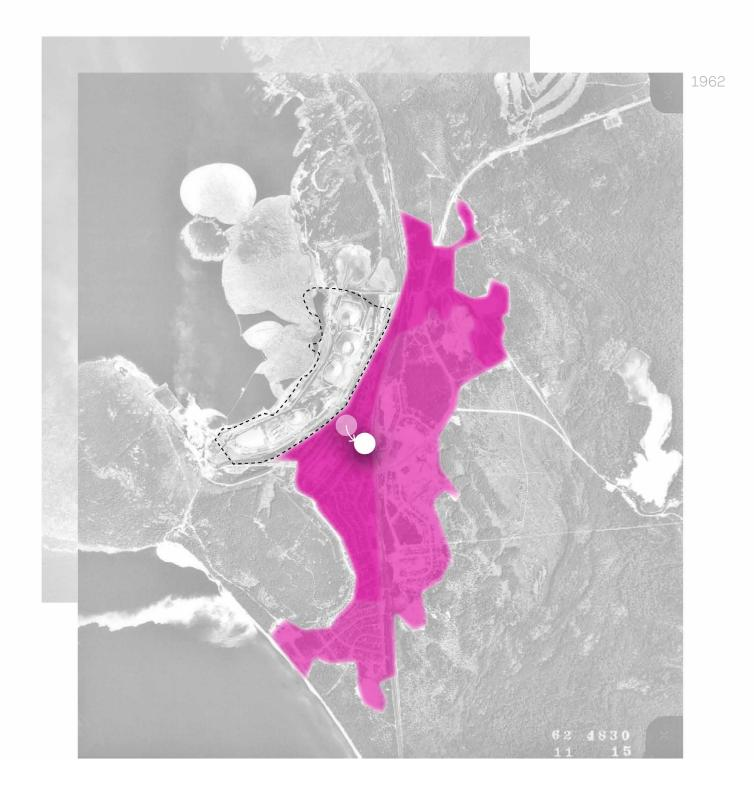


Нара Collaborative

As time has progressed, the town center has slowly grown away from the water. This project will aim to re-establish the waterfront as the hub for activity for the town. The Active Living center is the driving force in bringing the town center back to the water.



1947





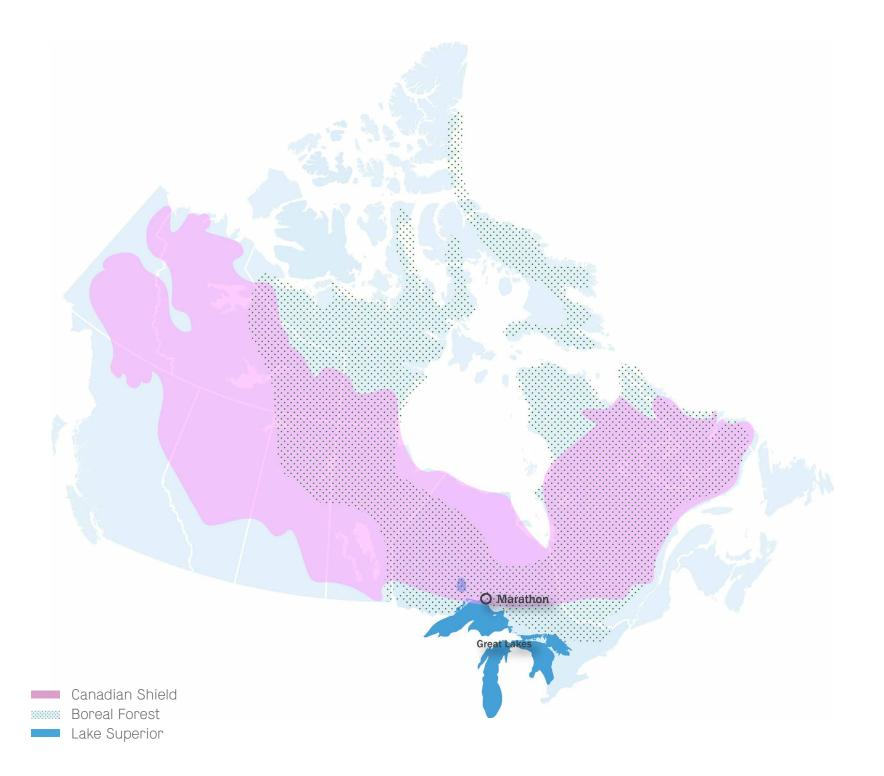
Urban Design




Urban Design



Amplify Natural Features



This site is uniquely located at the intersection of the Boreal Forest, the Canadian Shield, and the Great Lakes. This project aims to highlight these three iconic typologies.



The landscape painters were the first landscape designers, Lawren Harris, Pic Island



Rocks, vegetation and lake, Marathon ON

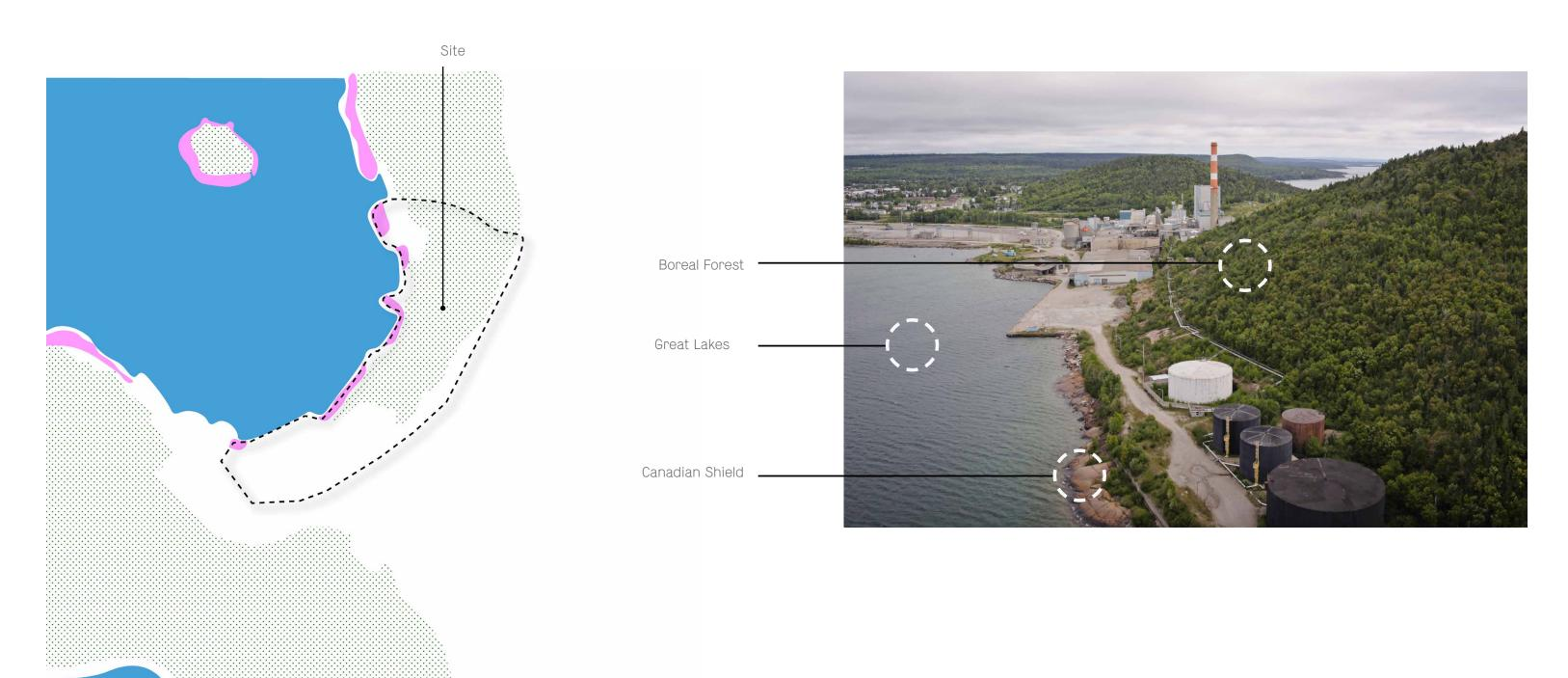


Boreal Forest, Canadian Shield and the great lakes comes together in the landscape



Pebble Beach, Lake Superior

Amplify Natural Features



Canadian Shield ::::: Boreal Forest Lake Superior

Regional Context



Site is located at the intersection of two trails. The Group of Seven and the Coastal Lagoon Trail. Reintegrate the site with the surrounding town, water and landscape by enhancing existing connections and providing new ones through placemaking and way-finding.



Group of Seven Lake Superior Trail



Pukaskwa National Park



Pic River



Canadian Pacific Railway







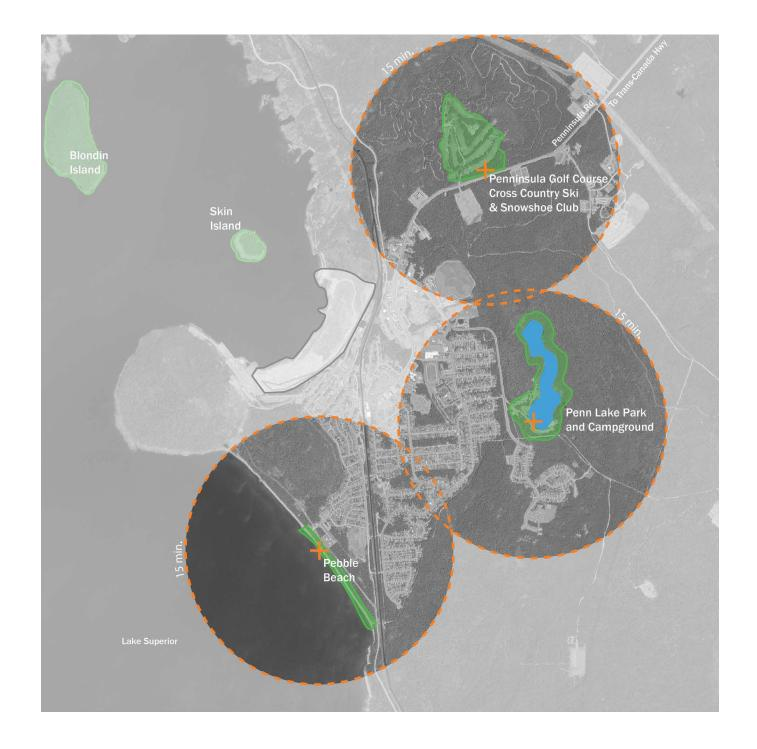
Peninsula Golf Course



Penn Lake Park



Marathon Cross Country Ski and Snowshoe Club





Pehble Beach



Peninsula Golf Course

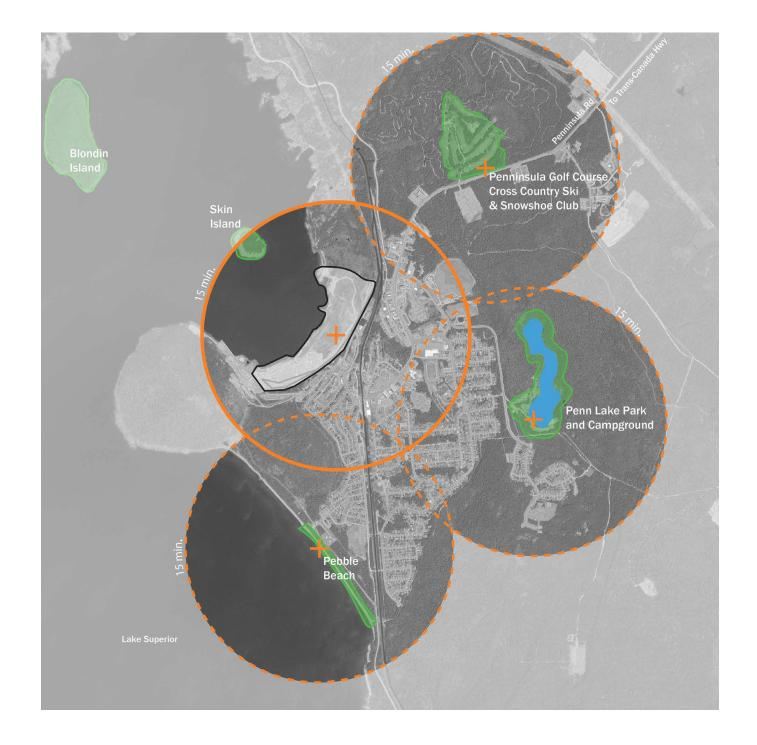


Penn Lake Park



Marathon Cross Country Ski and Snowshoe Club

Municipal Context







Peninsula Golf Course

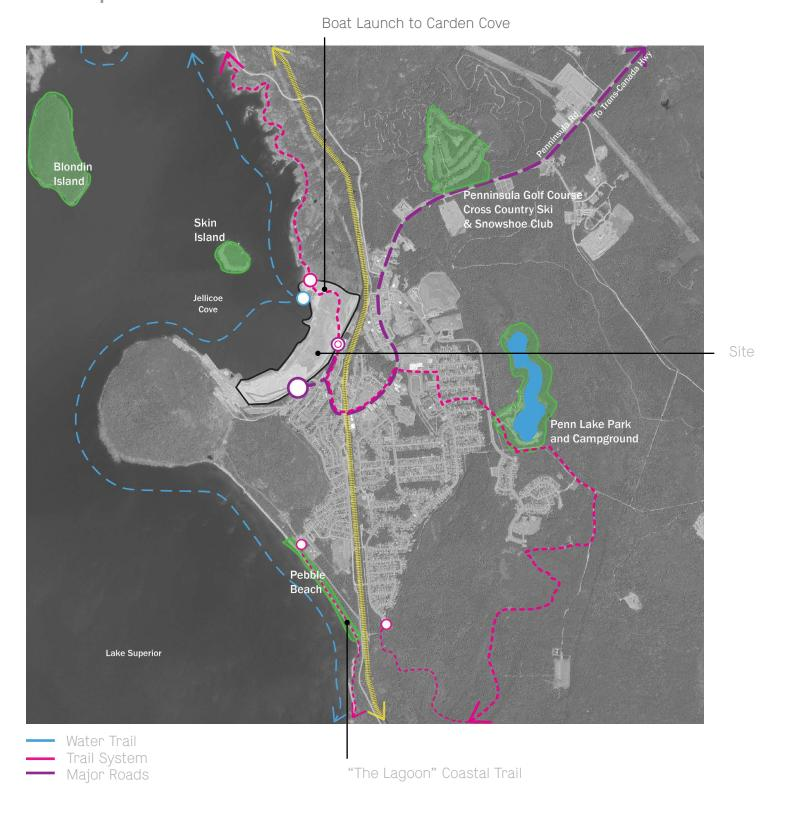


Penn Lake Park



Marathon Cross Country Ski and Snowshoe Club

Urban Design

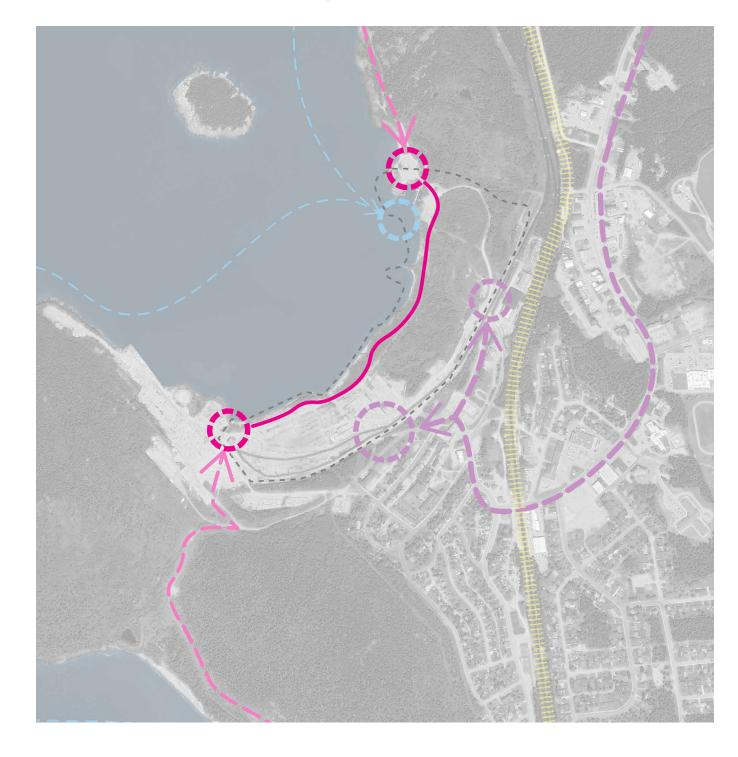






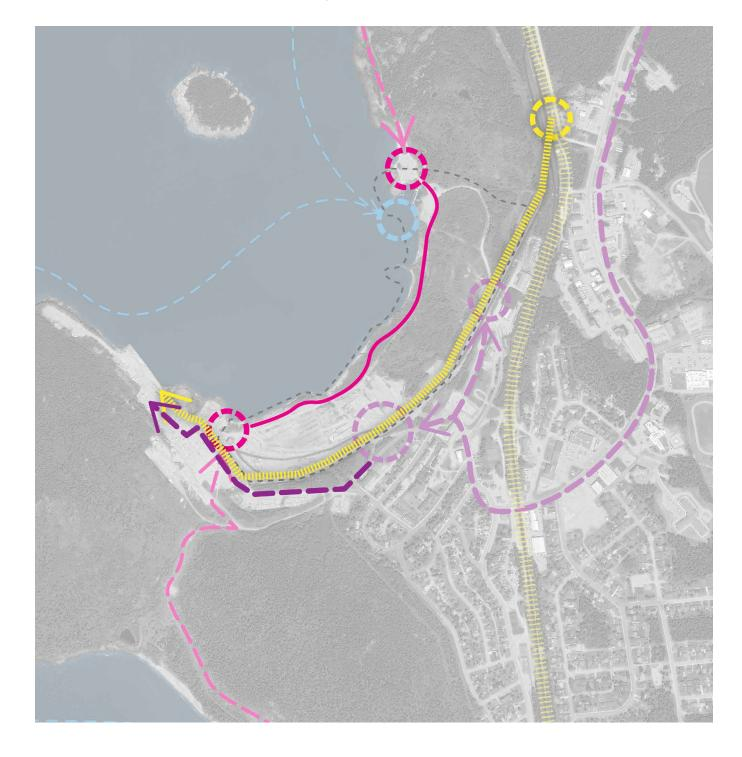


Site Specific - Connectivity



HAPA COLLABORATIVE





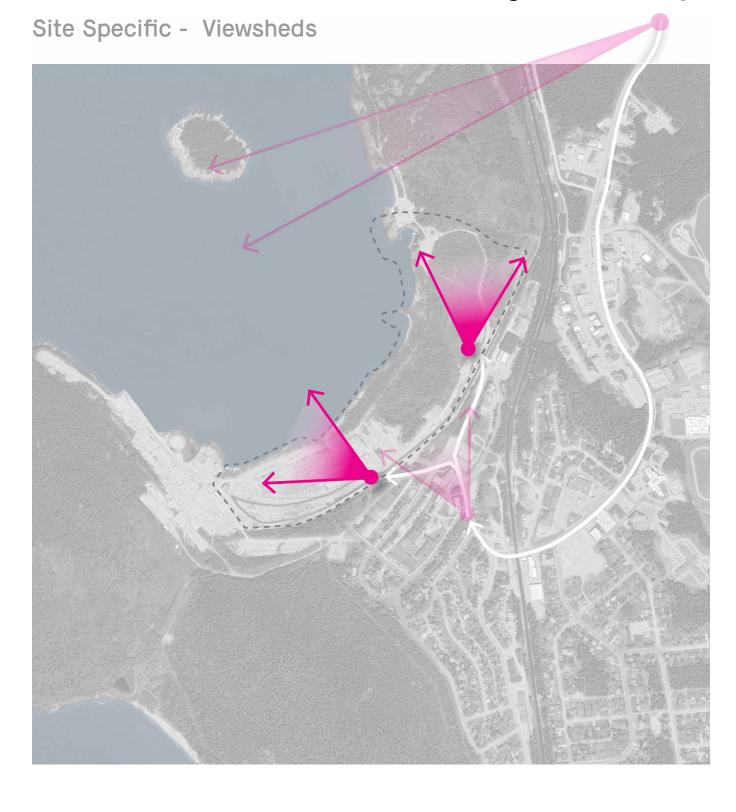


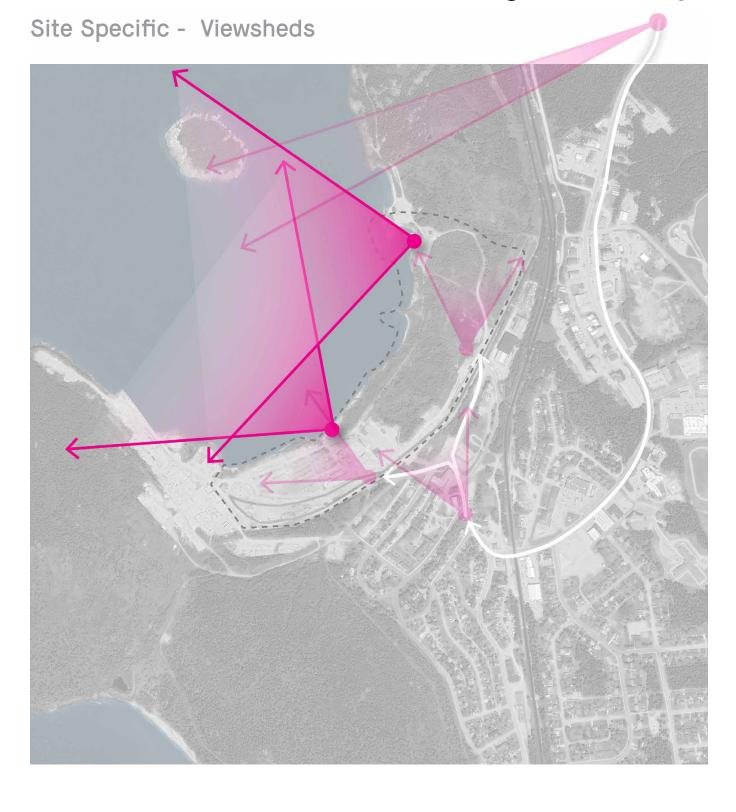












Activate the Waterfront



Thunder Bay Waterfront

Transform the waterfront to a destination by providing a wide range of programming that draws a diverse range of users and encourages 24/7 use of the space accessible to everybody.



Canal Park, Duluth Minnesota



Foot of Lonsdale, North Vancouver



Kawaki Waterfront Park, Richmond BC



Silent spaces, Thunder Bay, Spirit Garden

Activate the Waterfront

Formal Program

- Running Track
- Baseball Field
- Soccer Field
- Hockey Court
- Basket Court
- Tennis
- Pickleball
- Golf Practice Range and Putting Green

Informal Program

- Natural Playground
- Outdoor Fitness
- Stairs to the Lake
- Community Gardens
- Boreal Forest Garden
- Sliding Hill Campsites
- Sunset Amphitheater
- Dog park
- Picnic Area
- Boat ramp for Kayaking, Canoe and

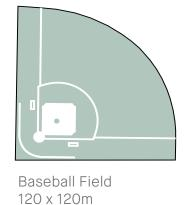
Trails and Heritage


- Waterfront Trail
- Industrial Artifacts
- Forest Trail
- Places of Cultural Heritage (Viewpoint Structure, Fire pit, Beach Pavilion)

Marathon ALC

- Pool
- Ice Rink
- Theatre
- Parking











Basketball

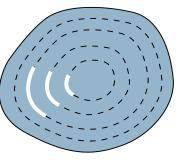


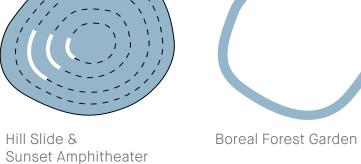
Pickleball

RV Camping

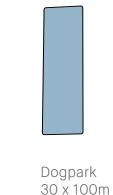
Running Track

100m

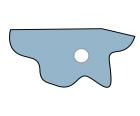
















Playground Stairs to Lake Outdoor Fitness







Industrial Artifacts



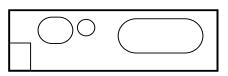





Ice Rink

3000 m2





Active Living Center 150 x 45m



ALC Extension 45 x 45m







Experience the Indigenous Heritage



Indigenous constructions Source: Parks Canada - Pukaskwa National Park

Explore the Indigenous history of the site, working together with Biigtigong First Nation in a partnership of trust and respect, striving to establish and maintain a harmonious working relationship. Place an emphasis on traditional materiality, practices and land-based education.



Learning and practices Source: Parks Canada - Pukaskwa National Park



Rose Hips, cultivated for a number of culinary and medicinal uses




Pukaskwa pit



Indigenous constructions, Thunderbay, Spirit Garden

Urban Design

Articulate Industrial Footprint



Use the industrial history of the site as a guiding framework for the programmatic organization of the space. Re-introduce Industrial features, materials and landforms.



Log Pile, Marathon ON. 1951



Hemlo Gold Mine



Aerial Footprint of Pulp Mill Operation, 1974



Boom and Jack ladder, 1983/84



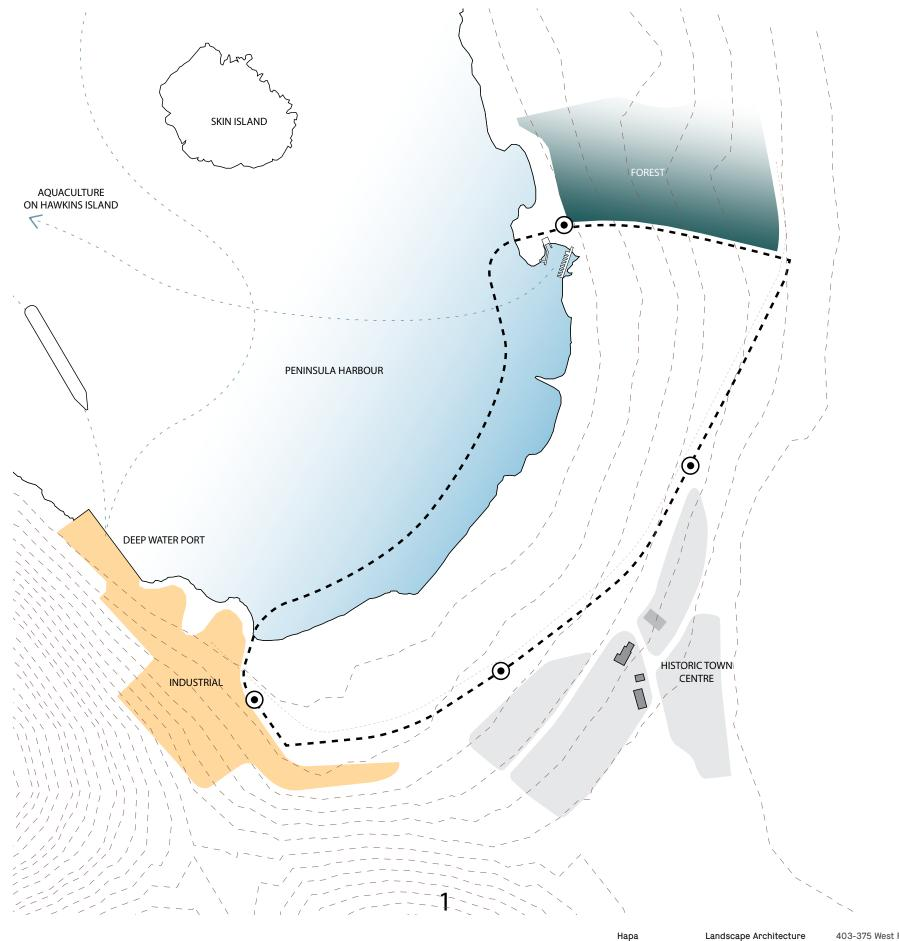
Industrial artifact on site to be relocated



The only industrial building left

Site Exploration

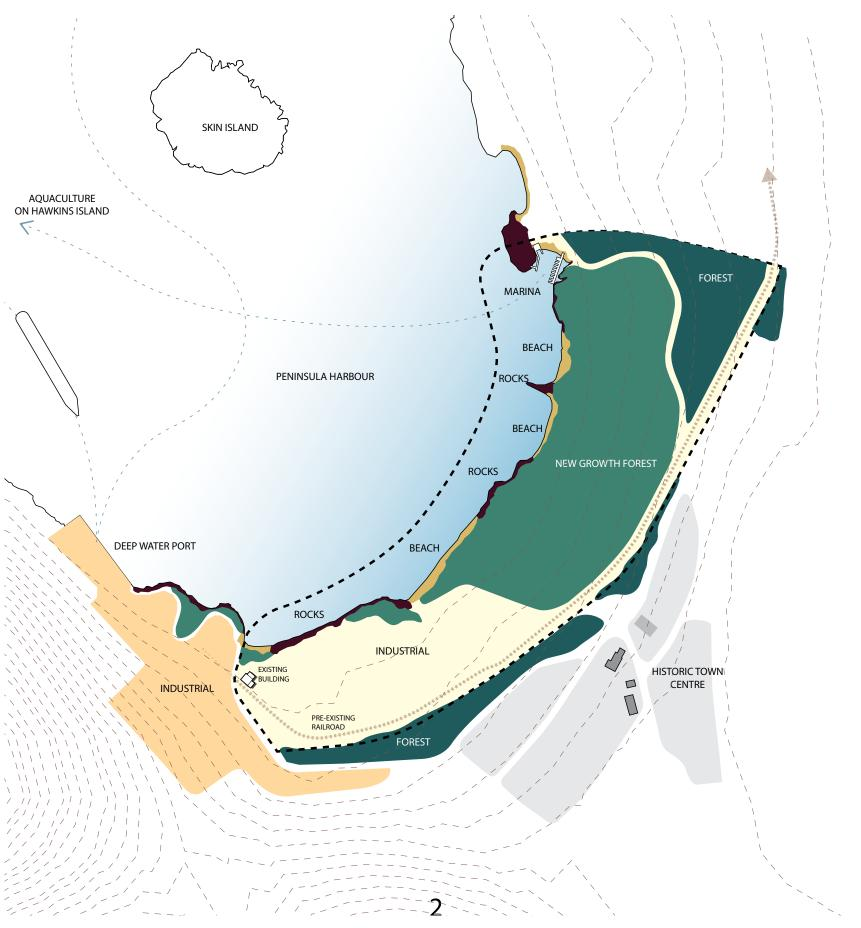
Context



BIG MOVES

- The site can act as a connector between current and future local economies
- Identifying industrial areas with deep water port, recreation area, residential and commercial area centred around the historic town centre and aquaculture site in the bay.

Existing Condition



TAKEAWAYS

1 Site has three distinct conditions: Forest

Industrial

Waterfront

Rock, Beach & Forest provide rythm along waterfront. Opportunity to break up the area into different zones

3 Industrial area is flat and open. Opportunity for more intensive development.

4 Forest area is a young forest.
Opportunity to preserve for more passive recreation ie.trails & low impact interventions.

Views and Access Points SKIN ISLAND AQUACULTURE ON HAWKINS ISLAND NEW GROWTH FOREST PENINSULA HARBOUR SUNSET VIEW BEACH / LAWN ACCES POINT WOODSON STREET NEW GROWTH FOREST DEEP WATER PORT LAWN HISTORIC TOWN CENTRE INDUSTRIAL ACCES POINT WINTON STREET LAGOON COASTAL TRAIL 403-375 West Fifth Avenue Landscape Architecture Collaborative Urban Design Vancouver, BC V5Y 1J6

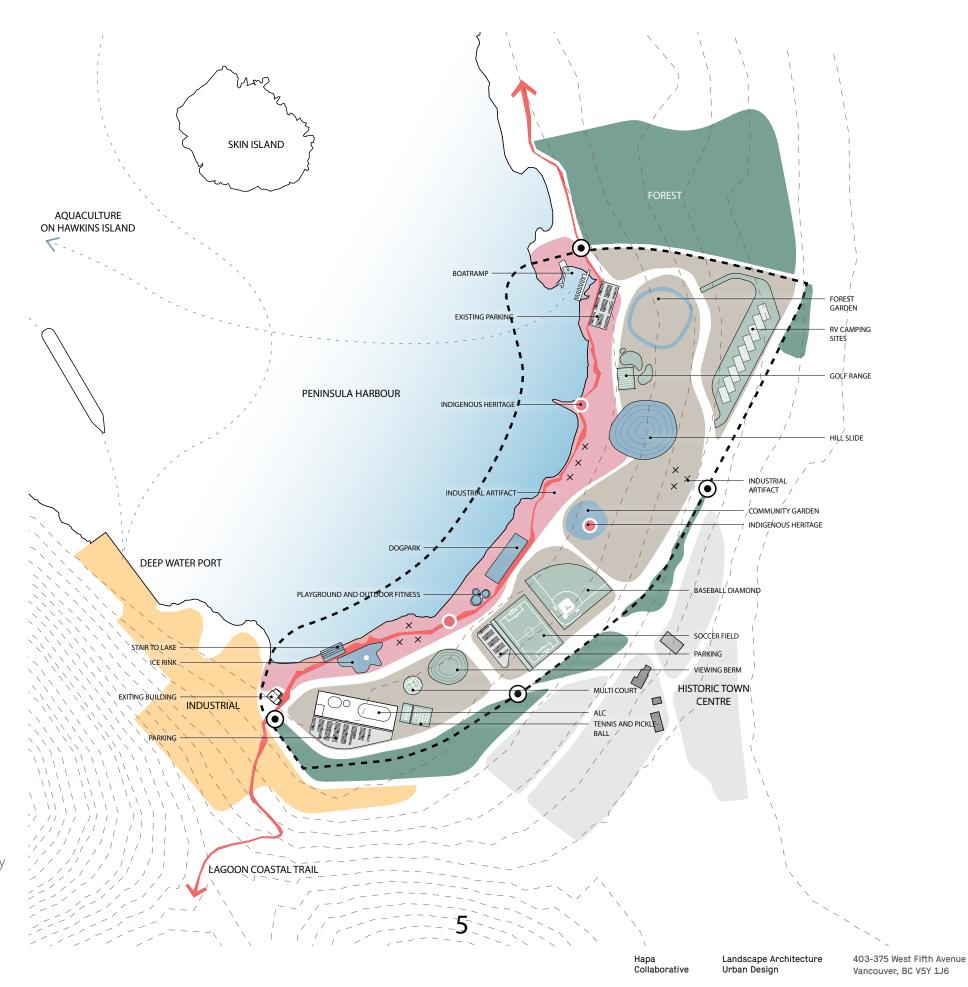
BIG MOVES

- Open up the forest to enhance views and connections.
- Group of Seven / Trans Canada Trail linkage opportunities along the waterfront
- Two disctict vehicular access points. One for each distinct zone (Forest & Industrial)

Zoning and Circulation SKIN ISLAND AQUACULTURE ON HAWKINS ISLAND FOREST PENINSULA HARBOUR DEEP WATER PORT **BIG MOVES** HISTORIC TOWN Break site down further into four CENTRE INDUSTRIAL programmatic areas Add watefront trail connection linking Group of Seven trail systems to Lagoon Trail Provide vehicle access that loops around building/parking area. LAGOON COASTAL TRAIL

- Provide vehicle access through existing forest area for access to marina & camping opportunities.

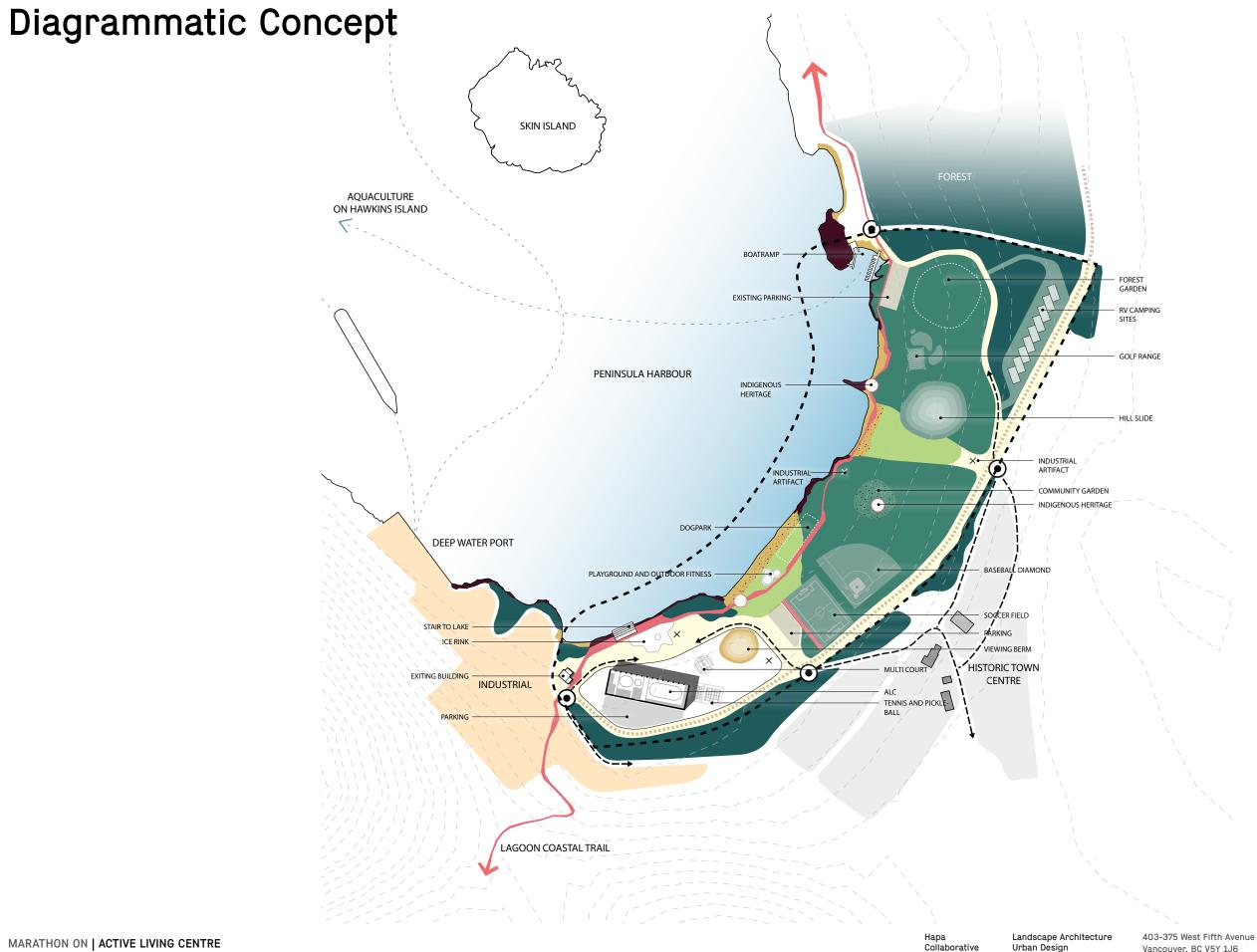
Programming



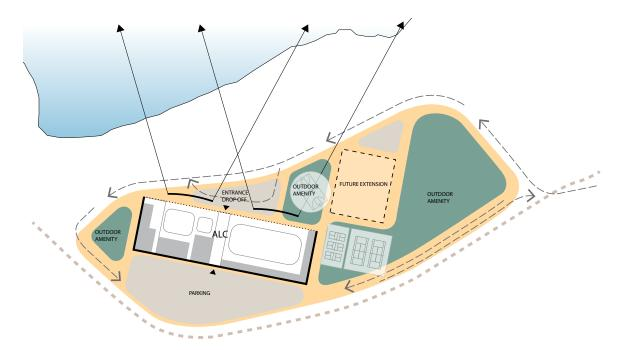
BIG MOVES

- Add program elements to zones to confirm spatial requirements
- Activate the waterfront with passive recreation opportunities
- Place more active programming away from water's edge

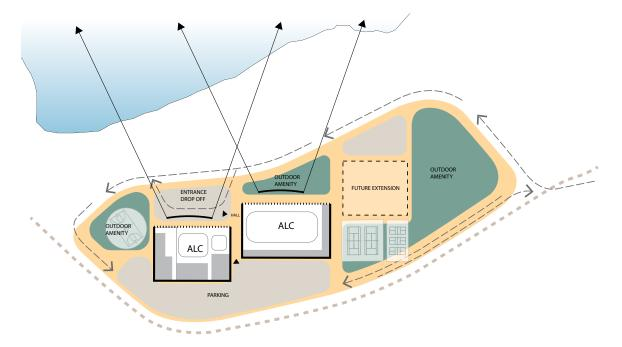
HAPA COLLABORATIVE



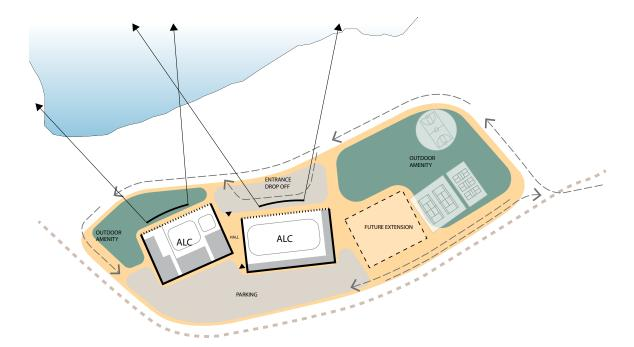
Building Layout Opportunities



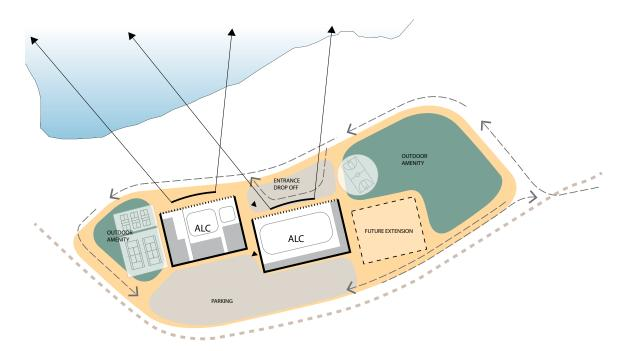
Option 1



Option 3



Option 2



Option 4

Urban Design

